UPCOMING PROJECTS

THE AMERICAN SOCIETY OF HIGHWAY ENGINEERS (ASHE) ALTOONA

VINCE GREENLAND, P.E.
ACTING DISTRICT EXECUTIVE



DESIGN INITIATIVES

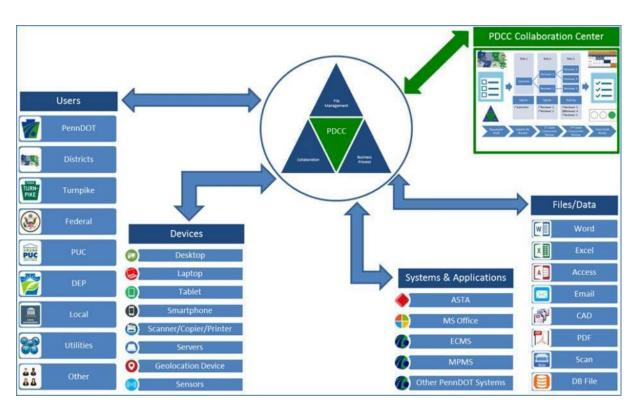
Design Collaboration

Digital Delivery

3D Modeling



What is Project Delivery Collaboration Center?

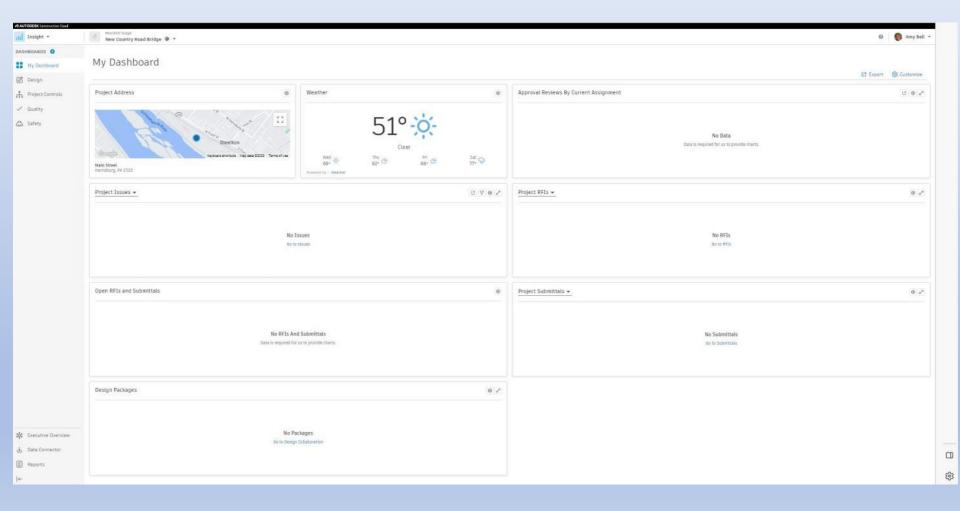


- Design "Hub"
- Interface with PennDOT Systems
- Workflows, dashboards, and "Separation of Duties" through user role authorizations
- Automate a significant portion of the current Design business processes and truly enable Design Teams to perform their daily operational tasks as an interactive and collaborative Team

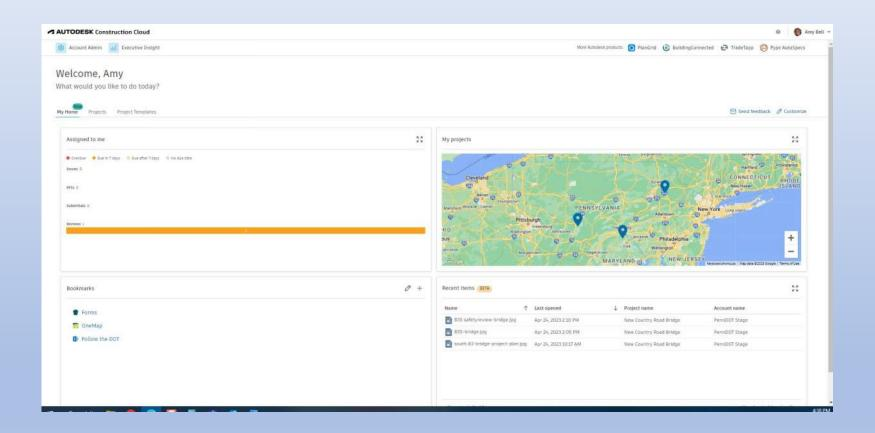
What is Autodesk Construction Cloud (ACC)?

- ACC is the core of the PDCC:
 - Administration and management of internal and external users
 - Project creation and management
 - Consistent File Folder structure
 - Approval Workflow processing for Review documents
 - Includes Plan Sheets and Drawings
 - Facilitates markups and versioning
 - Design Community Collaboration
 - Integrates / Interfaces with existing PennDOT Design systems

Project Dashboard



My Home Dashboard



Dashboard



Project Information

CE 1b Evaluation	31706	113390	08	21 - Dauphin	3012/031	Approved
CE 2 Evaluation	31710	93176	08	21 - Dauphin	4024/023	ADE-D Review
ED 2 Scoping	35875	115605	08	22 - Cumberland	0081/001	Preparation
ED 1b Evaluation	31711	85776	08	22 - Cumberland	0081/002	FHWA Review
CE 1b Evaluation	31712	113390	08	21 - Dauphin	3012/031	Approved
CE 2 Evaluation	31713	93176	08	21 - Dauphin	4024/023	HDTD Review

100391	2/0	1/3	E7 10	47 10	47 10	17.1	
78846	4/9	2/3	1/3	10 / 10 🗸	4 / 10	1/1 -	
							J

		#		Aerial Conflict	Underground Conflict	
MPMS	Complexity	Utilities	Let Date	Resolutions	Resolutions	Status
87535	Moderate	5	09/29/2022	0/9	0/10	Verification
100391	Non	2	06/29/2023	1/1 ~	0/1	Conflict
	Complex					Identification
78846 N	Moderate	7	08/29/2023	4/4 4	0/3	Conflict
						Resolution
90839	Moderate	5	09/29/2022	9/9	2/10	Pre-
						Construction

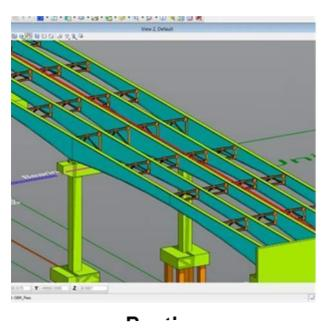
App ID	Туре	MPMS	District	County	Body of Water	Anticipated Date	Status
10247	Chapter 105 GP- 11	115605	80	Cumberland	Birch Run	7/31/2022	Authorized
10889	Chapter 105 Standard	85776	08	Cumberland	Susquehanna River	8/30/2022	Authorized
10935	Chapter 105 GP- 11	113390	08	Dauphin	Little Kettle Creek	8/15/2022	Authorized

Upcoming Schedule

- User Acceptance Testing: Late Summer 2023
- Initial version available: Late 2023
- Developing Training program

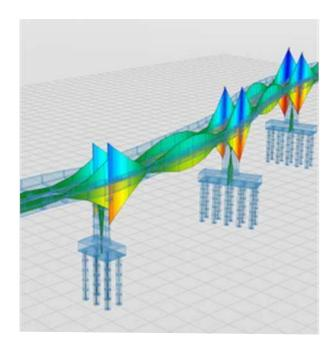
CADD/3D MODELING







1.14- 400

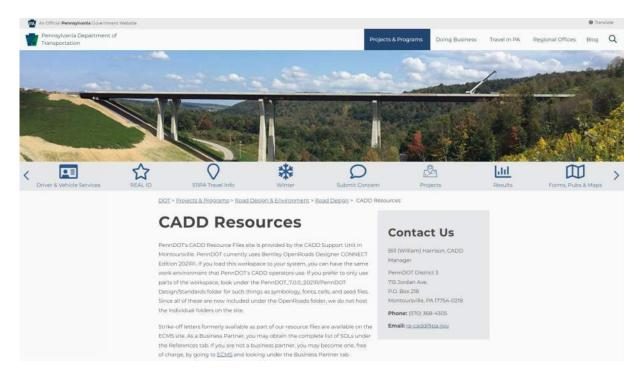


CADD Moving Forward



- Software Agnostic
- Autodesk Statekit Development
- Bentley Workspace Update

CADD Resources (pa.gov)



https://www.penndot.pa.gov/ProjectAndPrograms/RoadDesignEnvironment/RoadDesign/Pages/CADD-Resources.aspx

DISTRICT ADVERTISEMENT SUMMARY

State Projects

- 1 Engineering/Environmental Open End
- 1 Construction Inspection Open Ends
- 3 Local Bridge Inspection Agreements
- 1 Project Specific Open End Agreement (1 Bridge Project)
- 2 Project Specific Open End Agreements (1 Roadway Project Each)
- 5 Structure Agreements
- 1 Structure Agreement (3 Bridge Projects)
- 1 Structure Agreement (4 Bridge Projects)

17 Total Agreements



DISTRICTWIDE AGREEMENTS

1 – Engineering/Environmental Open End

- Engineering Emphasis
- \$2 Million
- Advertisement: 3rd Quarter 2023
- Execution Anticipated: 4th Quarter 2023

1 - Inspection Open End Agreement

- Inspection Emphasis
- \$2 Million
- Advertisement: September 2023
- Execution Anticipated: December 2023

3 – Local Bridge Inspection Agreements

- 3 Districtwide Agreements
- Each Agreement Emphasizes 2 Counties
- Advertisement: Fall 2023
- Execution Anticipated: Spring 2024



STATE PROJECTS



BLAIR COUNTY



ROUTE 1012 (10TH STREET) OVER BALD EAGLE CREEK

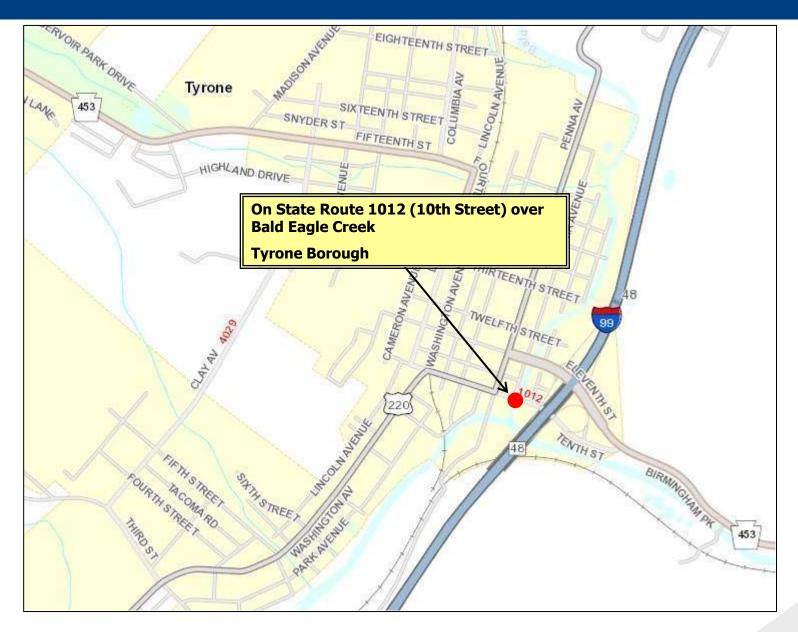


Scope: Superstructure Replacement on State Route 1012 (10th Street) over Bald Eagle Creek in Tyrone Borough, Blair County.

Construction Estimate: \$1.0 - \$5.0 Million Anticipated Bid Opening: 1st Quarter 2027



ROUTE 1012 10TH STREET OVER BALD EAGLE CREEK





ROUTE 3013 DUNNINGS HIGHWAY OVER BEAVERDAM CREEK

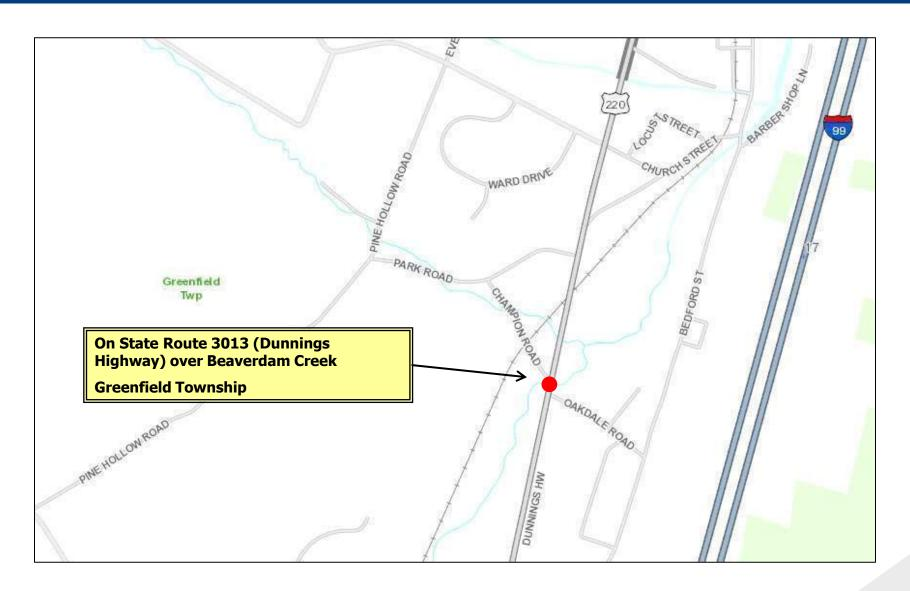


Scope: Rehabilitation on State Route 3013 (Dunnings Highway) over Beaverdam Creek in Greenfield Township, Blair County.

Construction Estimate: \$1.0 - \$5.0 Million **Anticipated Bid Opening:** 1st Quarter 2028



ROUTE 3013 DUNNINGS HIGHWAY OVER BEAVERDAM CREEK






CAMBRIA COUNTY



PA 53 CLEARFIELD VALLEY BLVD OVER BRUEBAKER RUN

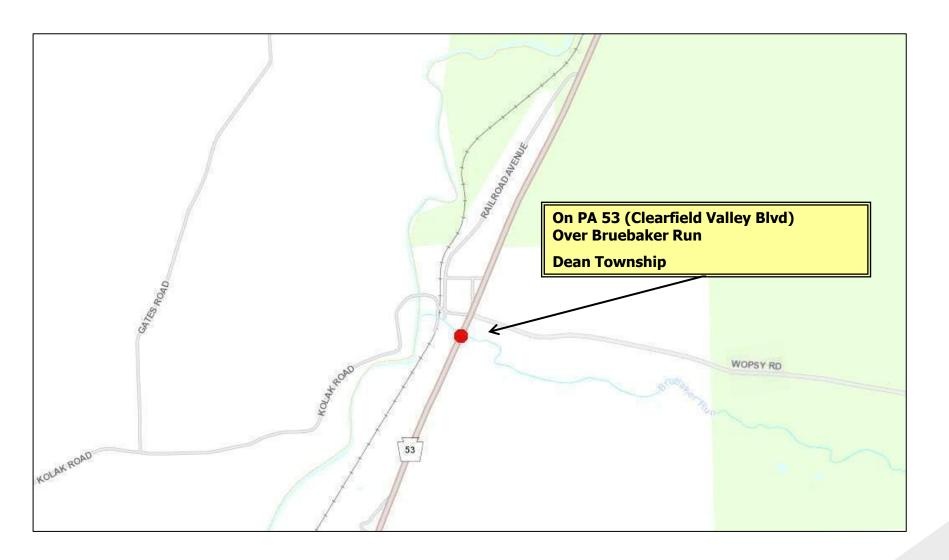


Scope: Structure Replacement on PA 53 (Clearfield Valley Blvd) over Brubaker Run near the intersection of State Route 1016 (Wopsy Road)

Construction Estimate: \$1.0 - \$5.0 Million **Anticipated Bid Opening:** 4th Quarter 2027



PA 53 CLEARFIELD VALLEY BLVD OVER BRUEBAKER RUN





HUNTINGDON COUNTY



PA 453 (BIRMINGHAM PIKE) FROM ROUTE 1017 SILVER BARN RD TO BLAIR COUNTY LINE



Scope: Resurfacing on PA 453 (Birmingham Pike) from State Route 1017 (Silver Barn Road) to Blair County Line in Birmingham Borough and Warriors Mark Township, Huntingdon County.

Construction Estimate: \$1.0 - \$5.0 Million **Anticipated Bid Opening:** 2nd Quarter 2027



PA 453 (BIRMINGHAM PIKE) FROM ROUTE 1017 SILVER BARN RD TO BLAIR COUNTY LINE

